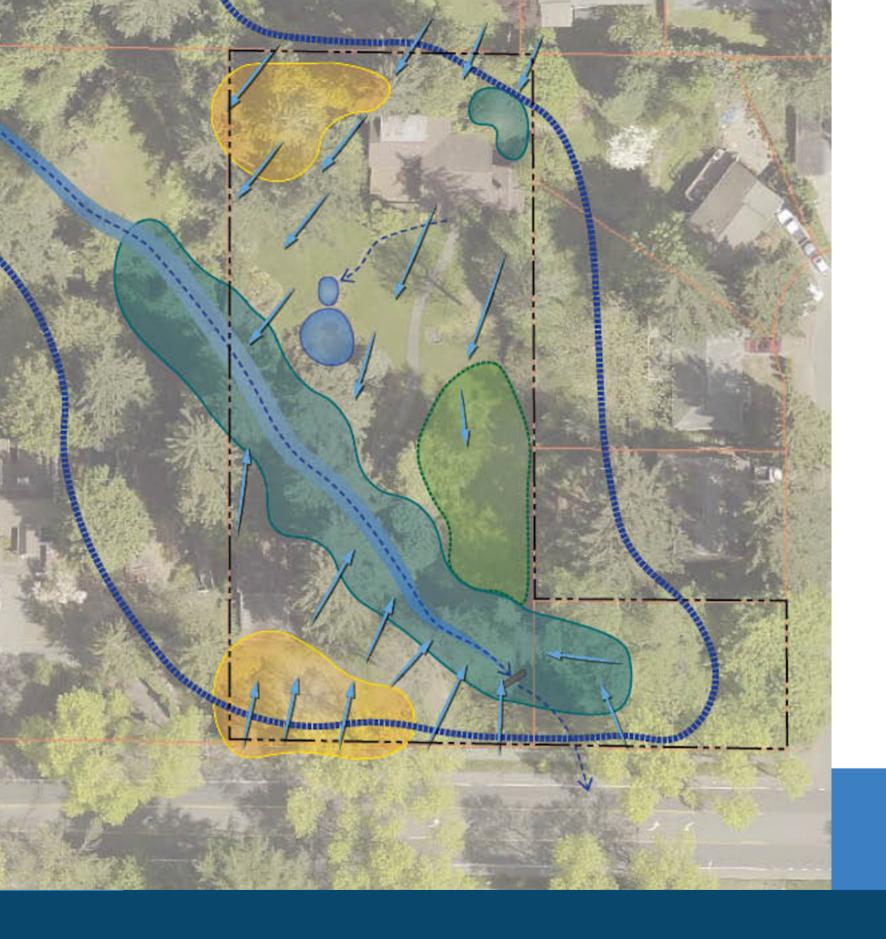
The following site assessments were shared with the community during round #1 of engagement.

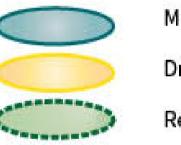


Unique hydrology—this is a special place!

The story of the watershed is written on the landscape.

Evidence of past conditions, patterns of high and low water.

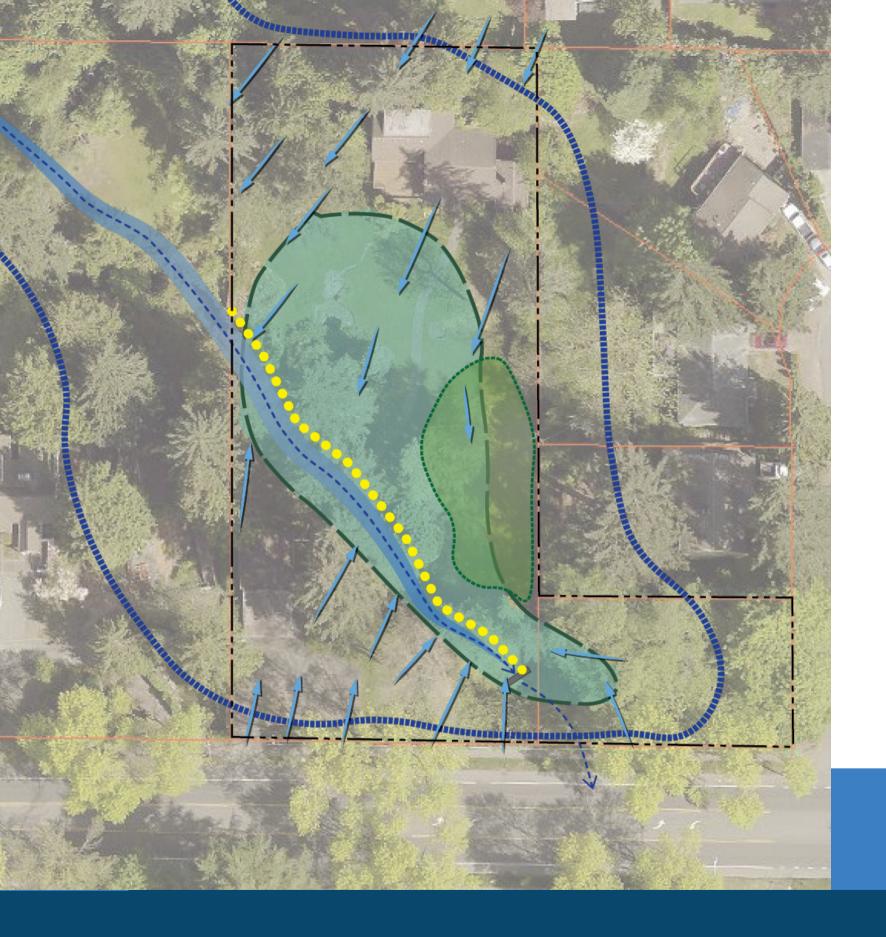




Moist/Wetter Drier

Regulated Wetland

Water, Wetland, and Hydrology



The creek currently has high, steep banks.

Increase creek access to site and its floodplain.

Restore in-creek natural processes.



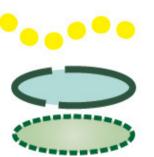


Surface Drainage

Floodplain

Hyporheic Flow

Above Ground Creek Flow



Remove channel confinement

Floodplain Reconnection

Regulated Wetland

Floodplain & Soils




Mature healthy trees.

Diversity of plants and microclimates.

Map Key

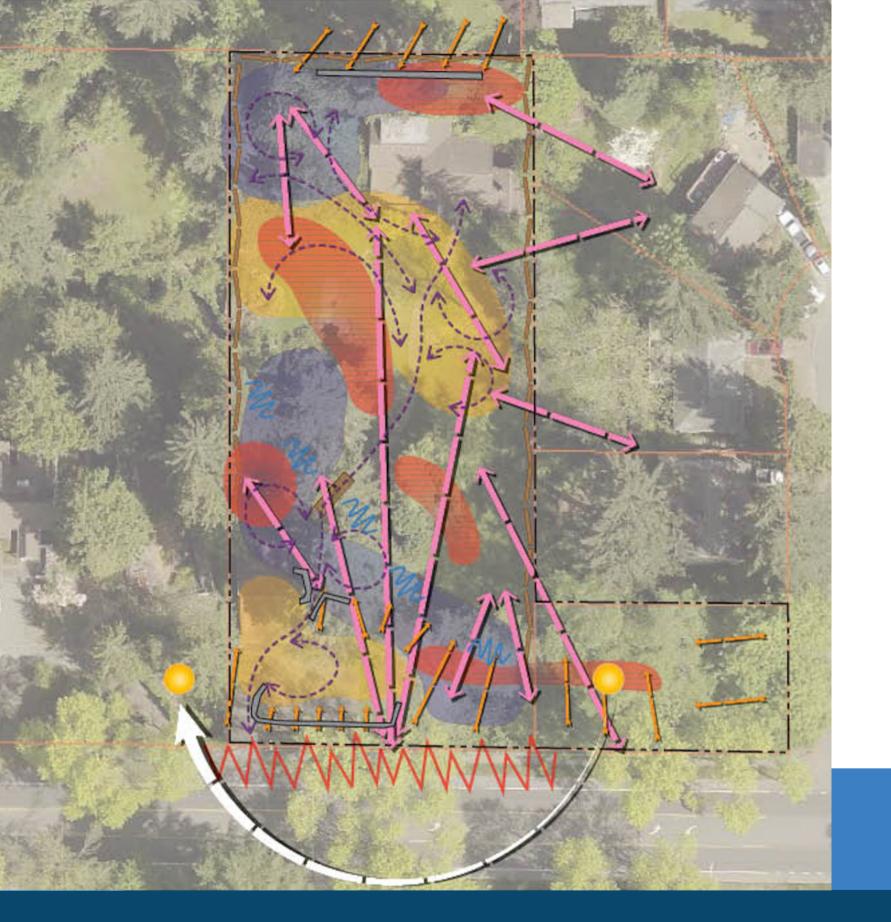




Mature Tree and Canopy

Downed Log

Vegetation



Sights, sounds, and sensations.

How are different areas of the park used?

How do different areas of the park make you feel?



Experience